

FarmBeats for Students

Precision Agriculture Experiences for School and Home <u>aka.ms/farmbeatsforstudents</u>

Welcome to **FarmBeats for Students**

Today's farms are beginning to look a lot more like smart cities. Growers are using modern techniques like sensors, computer vision, and artificial intelligence to acquire a more complete view of their crops. These methods help them make better decisions, discover inefficiencies, and unlock new insights into improving food production. The FarmBeats for Students program brings these modern tools into the hands of today's learners.

Program Overview

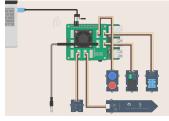
The program combines an affordable **hardware kit with curated curriculum and activities** designed to give students hands-on experience in applying precision agriculture techniques to food production. The learning progression enables students to easily see the **connections between these modern agriculture tools and the opportunities they afford.**





Learning Progression

Using the FarmBeats for Students program, students learn about AI, Machine Learning, and the Internet of Things (IoT) by building a garden monitoring system.



Raspberry Pi with sensors kit


They assemble a **Raspberry Pi** equipped with atmospheric and environmental sensors to understand their soil's health, analyze data and make decisions. Using **Microsoft Excel**, they construct an agent to react to soil conditions and engage with big data sets to extract intelligence about the best greenhouse locations. Using **Lobe**, they build their own machine learning models, applying the technique to predict nutrient problems in their plants and identify pests in their garden.

Aster 🗩 🖾 C - C - S - x Farlas	s Senancium - Enal D Spech			
No Henry Heart Dawn Paptiged Feedball Odd Parent Her Dendeger Hep <u>Belathanee</u> Hearthol C. IIX IXX BR. P. C			California Plants	All Images
Vec 007 U.D U.D U.D E.C BOA OF CONTROL OF CO			🖉 Label	Correct 80%
xoo +			🛛 Train	
2 Live Sensor Dashboard <u>domtConformion</u> 2			oß Play	
Herry you can see the most reserve data collected from all the sensors on the H. the x-axis on the chart shows you the most recent zzt rune of data. Shading for each sensor indicates the parameters you have set for thet	Soil Temperature (7)	Air Tempenitane (7)	All Images 02%	
1 secure to adjuste the agent. 0 P you haven't idenaity, canned your Price your sceepalar via 100 and in the obbox above, yoken likes thesame, Connect a Davies, then Sart Data.			Fem 25%	Ferry Marcanta /
11 12 13			Madrone 85%	Incorrect 20%
15 10 17 Sunlight Visible (kenera)	tioner 3 Hi here 20 20 200	Air Hamidity (%)	Toyon 28 %	
90 95 96 97 98	à	- M	Marganita 12%	
			80% of your images are	Manuarita 2
27 27 28 29 7/mm ² N 10 PH 30 201 7/mm ² Notes	2	1 0 00 00 000 000	predicted correctly, 20% incorrectly.	
29				

Visualize and analyze with Excel workbooks

Train machine learning models with Lobe

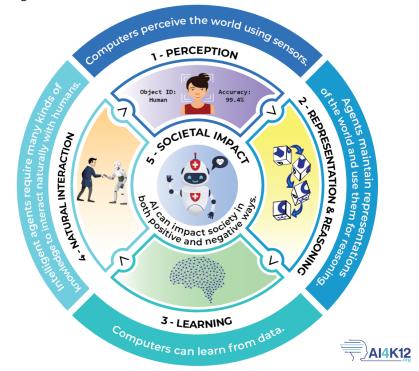
The course ends by introducing **Microsoft's Responsible AI Framework** and presents a discussion about some of the social and ethical challenges raised by this new technology.



Microsoft's Responsible AI Framework

Academic Alignment

All agricultural concepts and performance objectives in these activities are associated with the Learning Objectives (LO) and Enduring Understanding (EU) at grade levels 9 – 12 from the Al4K12 5 Big Ideas. The curriculum is also aligned to CSTA Standards, National AFNR Common Career Technical Core Standards, Next Generation Science Standards, and Common Core State Standards for high school math.



'Five Big Ideas in Al' infographic by AI4K12, https://ai4k12.org/resources/big-ideas-poster/ is licensed under CC BY-NC-SA 4.0 license, https://creativecommons.org/licenses/by-nc-sa/4.0/.

Software Requirements



EXCEL O365 DESKTOP

WINDOWS 10

Program Support

Stacey Wood <u>v-stwood@microsoft.com</u>

